REVERLY HILLS PRELIMINARY EARTHQUAKE FAULT ZONES FOR REVIEW PURPOSES ONLY TO BE SUPERSEDED ON OR ABOUT: January 11, 2018 Map Preparation by: Kate Thomas, CGS 118°30' 118°22'30" Scale 1: 24,000

Earthquake Zones of Required Investigation **Beverly Hills Quadrangle**

California Geological Survey

This Map Shows Both Alquist-Priolo Earthquake Fault Zones and Seismic Hazard Zones Issued for the Beverly Hills Quadrangle.

This map shows the location of Preliminary Alquist-Priolo (AP) Earthquake Fault Zones and Seismic Hazard Zones, also referred to here as Earthquake Zones of Required Investigation. These zones were prepared by the California Geological Survey (CGS) to assist cities and counties in fulfilling their responsibilities for protecting the public from the effects of surface fault rupture as required by the AP Earthquake Fault Zoning Act (Public Resources Code Sections 2621-2630). CGS also prepares Zones of Required Investigation for earthquake-triggered landslides and soil liquefaction as required by the Seismic Hazard Mapping Act (Public Resources Code Sections 2690-2699.6). The purpose of releasing these Preliminary Zones before zone maps become official is to allow for public review and

comment as described in the Policies and Criteria of the State Mining and Geology Board (California Code of Regulations Section 3602). For information regarding the general approach and recommended methods for preparing these zones, see CGS Special Publication 42, Fault-Rupture Hazard Zones in California. Special Publication 42 also contains information regarding the scope and recommended methods to be used in conducting required site investigations in Appendix C, Guidelines for Evaluating the Hazard of Surface Rupture. For a general description of the AP Act, CGS zonation programs, and related information, please refer to the CGS website at www.conservation.ca.gov/cgs/.

MAP EXPLANATION

ALQUIST-PRIOLO EARTHQUAKE FAULT ZONES

Earthquake Fault Zones Zone boundaries are delineated by straight-line segments; the boundaries define the zone encompassing active faults that constitute a potential hazard to structures from surface faulting or fault creep such that avoidance as described in Public Resources

Code Section 2621.5(a) would be required. Earthquake Fault Zones

(Not considered for this Preliminary Review) Zone boundaries are delineated as straight-line segments; the boundaries define the zone encompassing active faults that constitute a potential hazard to structures from surface faulting or fault creep such that avoidance as described in Public Resources Code Section 2621.5(a) would be required.

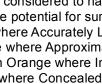
Faults considered to have been active during Holocene time and to have potential for surface rupture: Solid Line in Black or Red where Accurately Located; Long Dash in Black or Solid Line in

Purple where Approximately Located; Short Dash in Black or Solid Line in Orange where Inferred; Dotted Line in Black or Solid Line in Rose where Concealed; Query (?) indicates additional uncertainty. Evidence of historic offset indicated by year of earthquakeassociated event or C for displacement caused by fault creep.

SEISMIC HAZARD ZONES

Areas where historical occurrence of liquefaction, or local geological, geotechnical and ground water conditions indicate a potential for permanent ground displacements such that mitigation as defined in Public Resources Code Section 2693(c) would be required.

Earthquake-Induced Landslide Zones Areas where previous occurrence of landslide movement, or local topographic, geological, geotechnical and subsurface water conditions indicate a potential for permanent ground displacements such that mitigation as defined in Public Resources Code Section 2693(c) would



OVERLAPPING ALQUIST-PRIOLO AND SEISMIC HAZARD ZONES

Overlap of Earthquake Fault Zone and Liquefaction Zone Areas that are covered by both Earthquake Fault Zone and Liquefaction

Overlap of Earthquake Fault Zone and Earthquake-Induced Landslide Zone Areas that are covered by both Earthquake Fault Zone and Earthquake-

Note: Mitigation methods differ for each zone -AP Act only allows avoidance; Seismic Hazard Mapping Act allows mitigation by engineering/geotechnical design as well as avoidance

ADDITIONAL INFORMATION

For additional information on the zones of required investigation presented on this map, the data and methodology used to prepare them, and additional references consulted, please refer to the following:

The Hollywood, Santa Monica and Newport-Inglewood Faults in the Beverly Hills and Topanga Quadrangles, Los Angeles County, California. California Geological Survey, Fault Evaluation Report FER-259.

Fault Evaluation Report FER-173.

http://gmw.conservation.ca.gov/SHP/EZRIM/Reports/FER/259/ The Northern Newport-Inglewood Fault Zone, Long Beach, Inglewood, Hollywood, and Beverly Hills Quadrangles, Los Angeles County, California. California Geological Survey,

http://gmw.conservation.ca.gov/SHP/EZRIM/Reports/FER/173/ For more information on the Alquist-Priolo Earthquake Fault Zoning Act please refer to:

Seismic Hazard Zone Report for the Beverly Hills 7.5-minute Quadrangle, Los Angeles County, California. California Geological Survey, Seismic Hazard Zone Report 023. http://gmw.conservation.ca.gov/SHP/EZRIM/Reports/SHZR/SHZR_023_Beverly_Hills.pdf

For more information on the Seismic Hazards Mapping Act please refer to: http://www.conservation.ca.gov/cgs/shzp/Pages/SHMPpgminfo.aspx

Click the link below to learn how to take greater advantage of the GeoPDF format of this map after downloading.

http://gmw.conservation.ca.gov/SHP/EZRIM/Docs/TerragoUserGuide.pdf

BEVERLY HILLS QUADRANGLE

EARTHQUAKE FAULT ZONES

Delineated in compliance with Chapter 7.5,
Division 2 of the California Public Resources Code (Alquist-Priolo Earthquake Fault Zoning Act)

PRELIMINARY REVIEW MAP

Released: July 13, 2017 To Be Superseded on or About: January 11, 2018

SEISMIC HAZARD ZONES

Delineated in compliance with Chapter 7.8, Division 2 of the California Public Resources Code (Seismic Hazards Mapping Act)

OFFICIAL MAP

Released: March 25, 1999

IMPORTANT PLEASE NOTE THE FOLLOWING FOR ZONES SHOWN ON THIS MAP

1) This map may not show all faults that have the potential for surface fault rupture, either within the Earthquake Fault Zones or outside their boundaries. Additionally, this map may not show all areas that have the potential for liquefaction, landsliding, strong earthquake ground shaking or other earthquake and geologic hazards. Also, a single earthquake capable of causing liquefaction or triggering landside failure will not uniformly affect the entire

2) Faults shown are the basis for establishing the boundaries of the Earthquake Fault Zones.

3) The identification and location of these faults are based on the best available data. However, the quality of data used is varied. Traces have been depicted as accurately as possible at a map scale of 1:24,000.

4) Liquefaction zones may also contain areas susceptible to the effects of earthquake-induced landslides. This situation typically exists at or near the toes of existing landslides, downslope from rockfall or debris flow source areas, or adjacent to steep stream banks.

5) Landslide zones on this map were determined, in part, by adapting methods first developed by the U.S. Geological Survey (USGS). Landslide hazard maps prepared by the USGS typically use experimental approaches to assess earthquake-induced and other types of landslide hazards. Although aspects of these new methodologies may be incorporated in future CGS seismic hazard zone maps, USGS maps should not be used as substitutes for

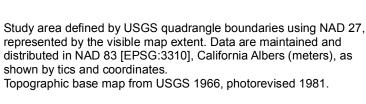
6) USGS base map standards provide that 90 percent of cultural features be located within 40 feet (horizontal accuracy) at the scale of this map. The identification and location of liquefaction and earthquake-induced landslide zones are based on available data. However, the quality of data used is varied. The zone boundaries depicted have been drawn as accurately as possible at this scale.

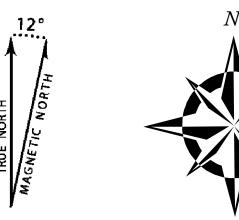
these Official SEISMIC HAZARD ZONES maps.

information regarding the location of such mitigated areas.


7) Information on this map is not sufficient to serve as a substitute for the geologic and geotechnical site investigations required under Chapters 7.5 and 7.8 of Division 2 of the California Public Resources Code. 8) Seismic Hazard Zones identified on this map may include developed land where delineated hazards have already been mitigated to city or county standards. Check with your local building/planning department for

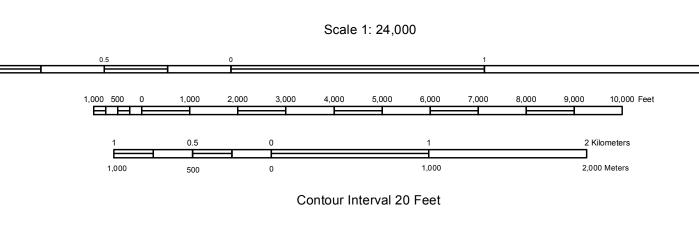
9) DISCLAIMER: The State of California and the Department of Conservation make no representations or warranties regarding the accuracy of the data from which these maps were derived. Neither the State nor the Department shall be liable under any circumstances for any direct, indirect, special, incidental or consequential damages with respect to any claim by any user or any third party on account of or arising from the use of this map.





Declination, 2017







California Geological Survey Geologic Information and Publications 801 K Street, MS 14-34 Sacramento, CA 95814-3532 www.conservation.ca.gov/cgs



